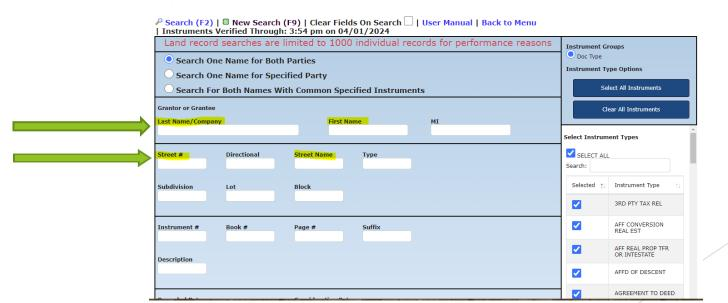
How to find your deed or plat....

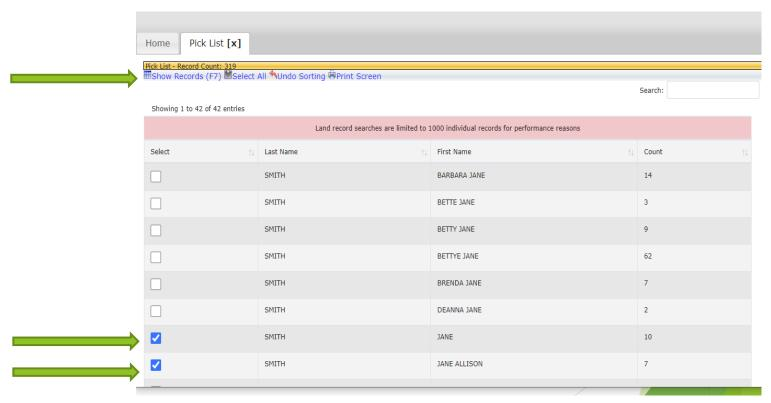
Step one: Click on land records search



Step two: Enter either the name of the owner or the address, but not both. When entering the address only put the street # and name. Don't adjust any other search options. Press enter or F2 (If the system is given too much information it will not return the results).

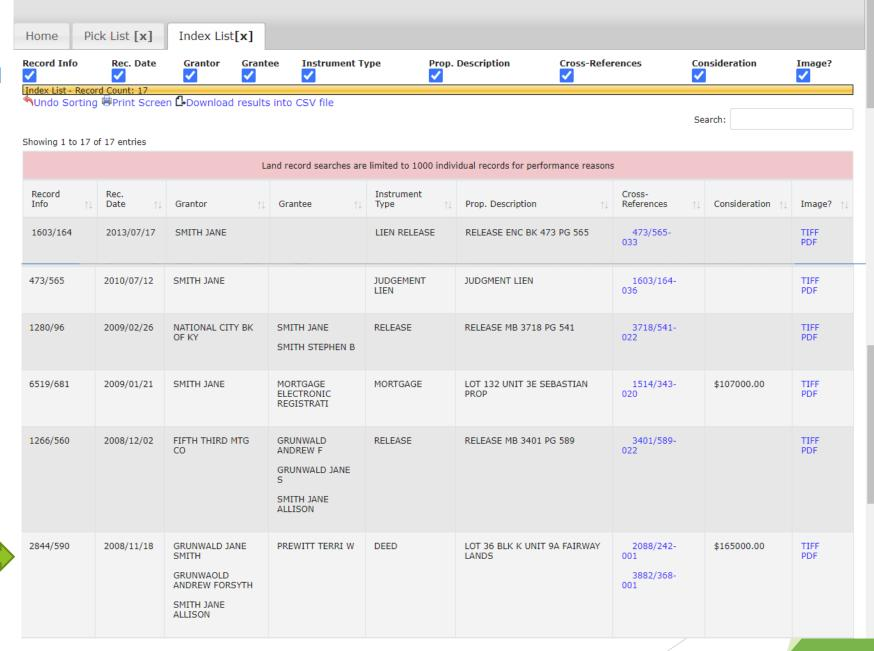


Step three: Select all applicable variations of the name and press show records or F7

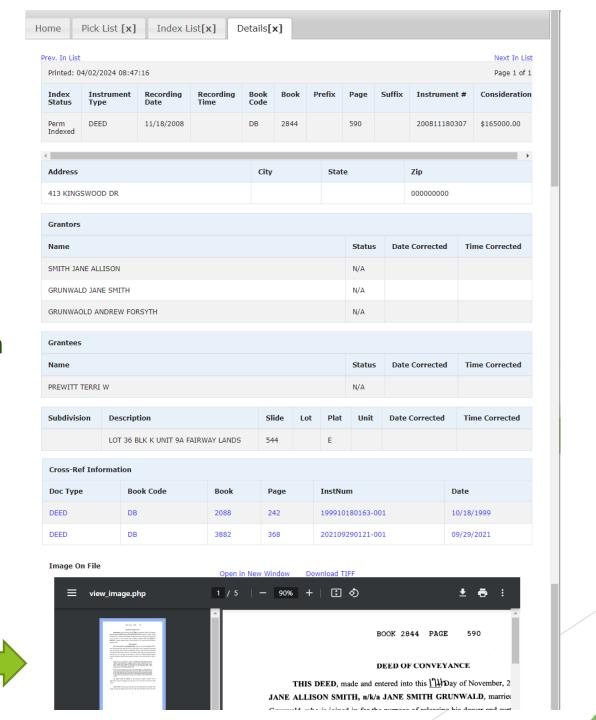


The next screen with show the search results

Step four: Scroll down until you find the record you are looking for and double click or select the record. In our case we are looking for the deed.



From here you will find all the indexed information on the deed and an image of the actual deed itself. If you were only looking for the deed, congratulations you can stop here. For a plat please continue on.




You can either print a copy of the deed or view and write down the information off of the deed.

 To find your plat go to the legal description of the property.

> This will usually be located on the first or second page, occasionally the second to last.

 You will need the plat cabinet and slide reference, as well as the lot and block information.



WITNESSETH

THAT FOR AND IN CONSIDERATION of the sum of

in hand paid by the second

party, the receipt of which is hereby acknowledged, said party of the first part have bargained and sold and do hereby grant and convey in fee simple to party of the second part, her heirs and assign forever, all of her right, title and interest, in and to the following described property located in Lexington, Fayette County, Kentucky, and which is more fully described as follows, to wit:

Being all of Lot 36, Block K, Unit 9-A, Kingswood (f/k/a Kingsway) Drive, Fairway Lands Subdivision, Lexington, Fayette County, Kentucky as shown on plat of record in Plat Cabinet E, Slide 544, in the Office of the Fayette County Court Clerk, being known and described as 413 Kingswood Drive, f/k/a Kingsway Drive, Lexington Kentucky; and,

Being the same property conveyed to Jane Allison Smith, a single person, of record in Deed Book 2088, Page 242 of record in the Office of the Fayette County Cont Clerk, dated July 30, 1999; being the same property erroneously described in the Trustee Deed recorded on March 30, 1994 as being recorded in Plat Cabinet E, Slide 524 (formerly Plat Book 3, Page 160), wherein the correct Slide Number is 544:

TO HAVE AND TO HOLD the above-described property, together with all appurtenances thereunto belonging unto said party of the second part, her heirs and assign forever.

SAID PARTY of the first part, do hereby release and relinquish unto the said party of the second, her heirs and assigns, forever all of her right, title, and interest in and to the above-

1

Once you have this information you can close out all of your open tabs and go back to the home search screen.

Start by clearing out any previous search information.

Next enter the plat cabinet letter in the book field and the slide number in the page field. *

Being all of Lot 36, Block K, Unit 9-A, Kingswood (f/k/a Kingsway) Drive, Fairway Lands Subdivision, Lexington, Fayette County, Kentucky as shown on plat of record in Plat Cabinet E, Slide 544, in the Office of the Fayette County Court Clerk, being known and described as 413 Kingswood Drive, f/k/a Kingsway Drive, Lexington Kentucky; and,

Being the same property conveyed to Jane Allison Smith, a single person, of record in Deed Book 2088, Page 242 of record in the Office of the Fayette County Court Clerk, dated July 30, 1999; being the same property erroneously described in the Trustee Deed recorded on March 30, 1994 as being recorded in Plat Cabinet E, Slide 524 (formerly Plat Book 3, Page 160), wherein the correct Slide Number is 544:

Hit enter or Search F2

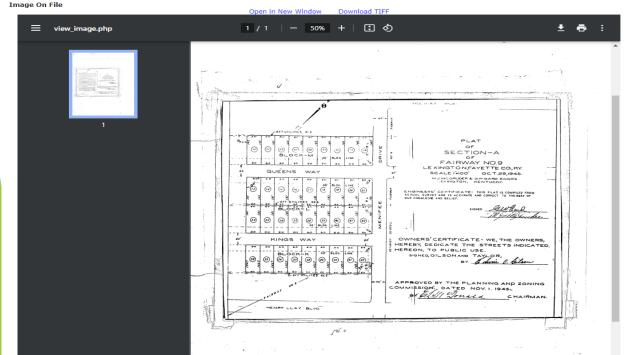
Home P Search (F2) | ■ New Search (F9) | Clear Fields On Search User Manual | Back to Menu | Instruments Verified Through: 3:54 pm on 04/01/2024 Land record searches are limited to 1000 individual records for performance Instrument Groups reasons Ooc Type Instrument Type Options Search One Name for Both Parties Search One Name for Specified Party Select All Instruments Search For Both Names With Common Specified Instruments Clear All Instruments **Grantor or Grantee** Last Name/Company Select Instrument Types SELECT ALL Street # Directional Street Name Type Instrument Type Subdivision **Block** Lot 3RD PTY TAX REL **✓** AFF CONVERSION REAL EST Book # Page # AFF REAL PROPITER E, : 544, ir OR INTESTATE Description AFFD OF DESCENT AGREEMENT TO DEED Recorded Between **Consideration Between** AGREEMENT TO MTG **Begin Date** End Date Start Amount **End Amount** ARTICLES DISSOL MM/DD/YYYY MM/DD/YYYY ASSGN LAND

*If the plat cabinet is a number instead of a letter, you will need to use the conversion chart located at <u>Fayette County Clerk</u> under Land Records FAQ, the last question.



Your results list will look similar to this. Select or double click the "plat" record.





As before it will give you the indexed details of the plat and an image. You can find your particular lot and block and either print or download a copy.

Congratulations!! You found your plat!